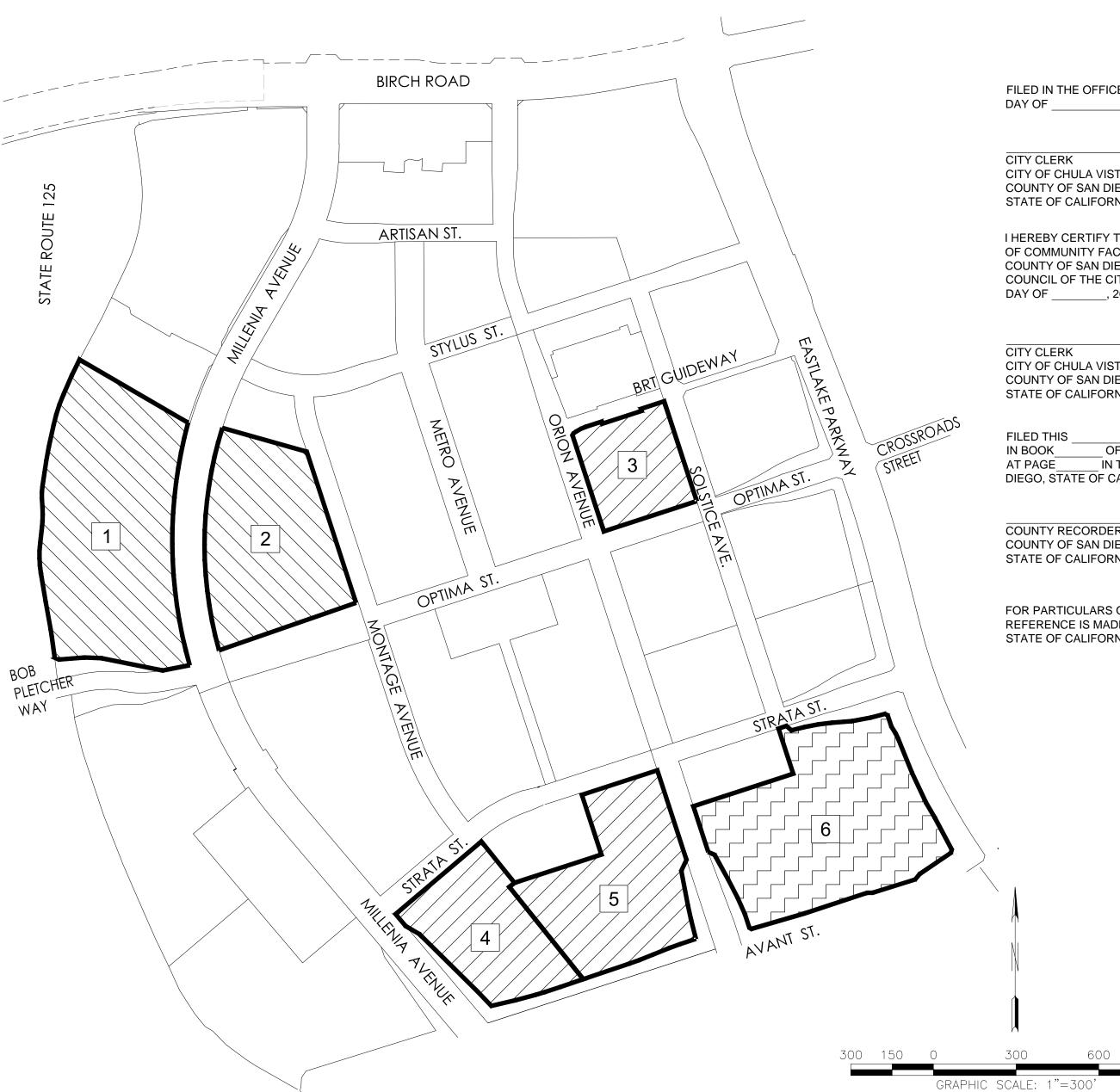
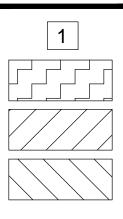
PROPOSED BOUNDARIES OF COMMUNITY FACILITIES DISTRICT NO. 16-I (MILLENIA) CITY OF CHULA VISTA COUNTY OF SAN DIEGO



MAP REFERENCE NO.	ASSESSOR PARCEL NO.
1	643-060-51
2	643-060-57
3	643-060-61
4	643-060-67
5	643-060-64
6	643-060-34

LEGEND FOR SHEET 1



IMPROVEMENT AREA NO. 1 BOUNDARY MAP REFERENCE NUMBER

ZONE A

ZONE B ZONE C



5620 FRIARS ROAD SAN DIEGO, CA 92110 619.291.0707

STATE OF CALIFORNIA

SHEET 1 OF 2

FILED IN THE OFFICE OF THE CITY CLERK OF THE CITY OF CHULA VISTA THIS _____ DAY OF _____, 2016.

CITY OF CHULA VISTA COUNTY OF SAN DIEGO STATE OF CALIFORNIA

I HEREBY CERTIFY THAT THE WITHIN MAP SHOWING THE PROPOSED BOUNDARIES OF COMMUNITY FACILITIES DISTRICT NO. 16-I (MILLENIA), CITY OF CHULA VISTA, COUNTY OF SAN DIEGO, STATE OF CALIFORNIA, WAS APPROVED BY THE CITY COUNCIL OF THE CITY OF CHULA VISTA, AT A MEETING THEREOF, HELD ON THE DAY OF _____, 2016, BY ITS RESOLUTION NO.

CITY OF CHULA VISTA COUNTY OF SAN DIEGO STATE OF CALIFORNIA

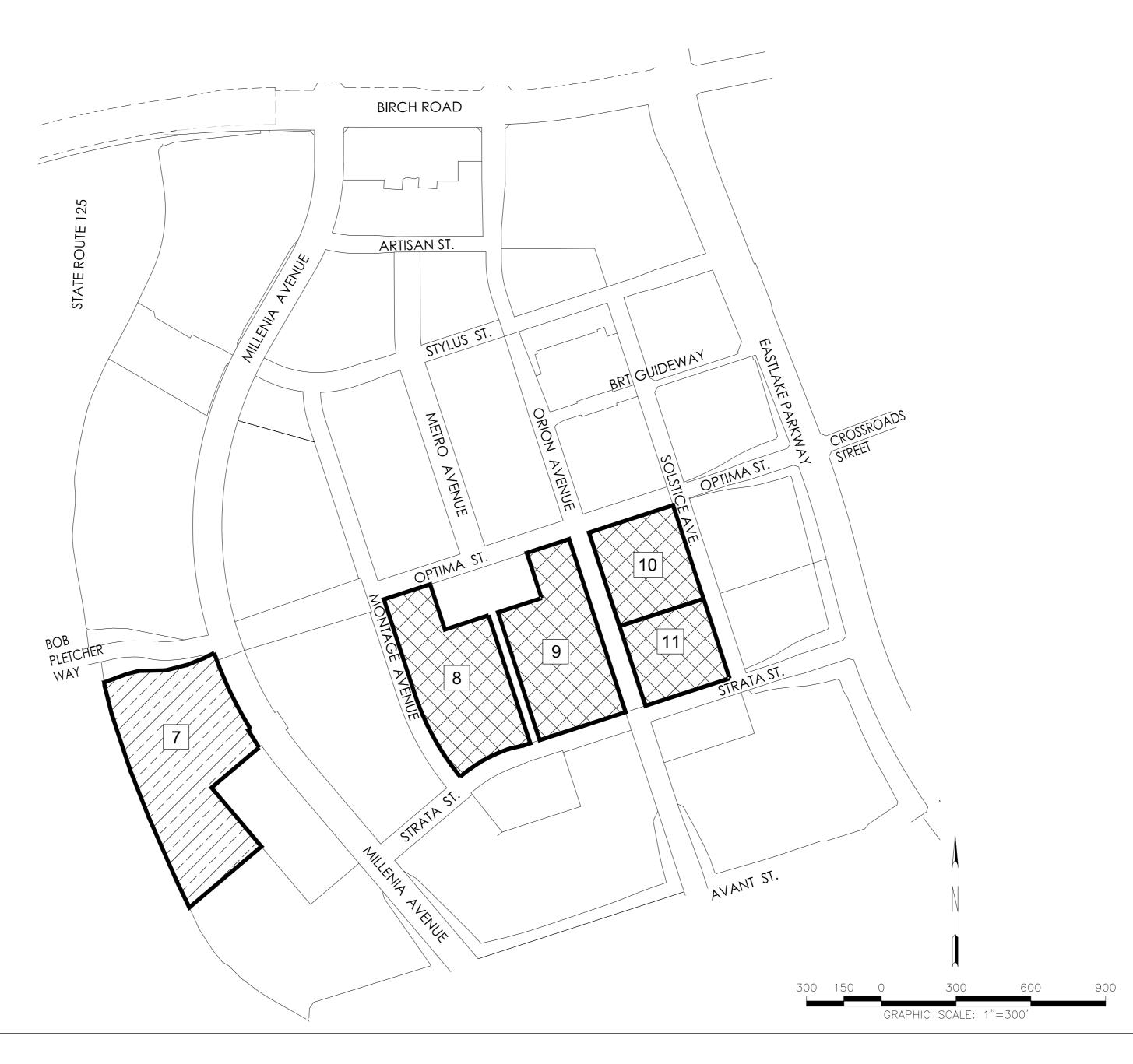
DAY OF , 2016, AT THE HOUR OF O'CLOCK M, OF MAPS OF ASSESSMENT AND COMMUNITY FACILITIES DISTRICTS IN THE OFFICE OF THE COUNTY RECORDER OF THE COUNTY OF SAN DIEGO, STATE OF CALIFORNIA.

COUNTY RECORDER COUNTY OF SAN DIEGO STATE OF CALIFORNIA

FOR PARTICULARS OF THE LINES AND DIMENSIONS OF ASSESSOR PARCELS, REFERENCE IS MADE TO THE MAPS OF THE ASSESSOR, COUNTY OF SAN DIEGO, STATE OF CALIFORNIA.

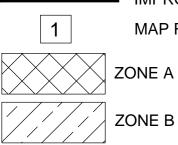
900

PROPOSED BOUNDARIES OF COMMUNITY FACILITIES DISTRICT NO. 16-I (MILLENIA) CITY OF CHULA VISTA



MAP REFERENCE NO.	ASSESSOR PARCEL NO.
7	643-060-69
8	643-060-65
9	643-060-72
10	643-060-62
11	643-060-63

LEGEND FOR SHEET 2



MAP REFERENCE NUMBER

RIC ENGINEERING COMPANY (FAX)619.291.4165

5620 FRIARS ROAD SAN DIEGO, CA 92110 619.291.0707

IMPROVEMENT AREA NO. 2 BOUNDARY

ZONE A

COUNTY OF SAN DIEGO STATE OF CALIFORNIA