



#### **Project Introduction**



#### **Background**

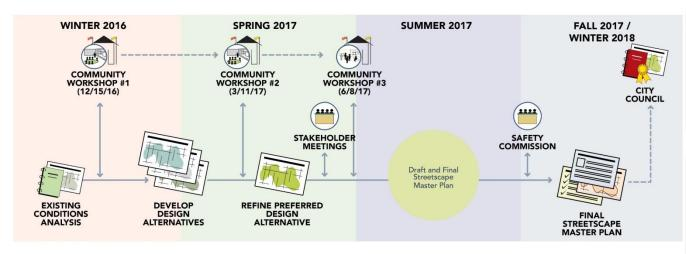
- 1.25-mile Bay Boulevard to Third Avenue
  - Linking Village District and Civic Center with Bayfront
  - Designed using the principles of "Complete Streets"
    - Balanced, connected, safe, and convenient transportation network
    - Serve all users via walking, biking, public transit, and driving
- Identified in General Plan and Urban Core Specific Plan
- August 2015 Active Transportation Program grant from SANDAG
- Design Team led by urban design firm, MIG
  - Rick Barrett Director, San Diego Operations
  - Kenya Huezo Project Associate
  - Subconsultants
    - Fuscoe Engineers (civil engineering)
    - Chen Ryan (transportation engineering)
    - Selbert Perkins Design Collaborative (signage and wayfinding)
- February 2018 Chula Vista Safety Commission Recommended Approval (7-0)

#### **Project Introduction**



#### **PROJECT OBJECTIVES**

- 1. Create overall streetscape master plan
- 2. Connect Third Ave to the Bayfront
- 3. Create a safe zone for pedestrians and bicyclists
- 4. Provide more trees and pedestrian plazas
- 5. Integrate water conservation design features
- 6. Incorporate historical and nature design elements



#### **COMMUNITY INPUT SO FAR**

- 1. December 15, 2016 Workshop #1 at the Chula Vista Farmer's Market
- 2. March 11, 2017 Workshop #2 pop-up event
- 3. June 8, 2017 Workshop #3 at City Council Chambers
- 4. Top Community Preferences, incorporated into Concepts:
- Improved bike facilities
- Enhanced pedestrian experience
- New signage and lighting
- Additional street trees and plazas



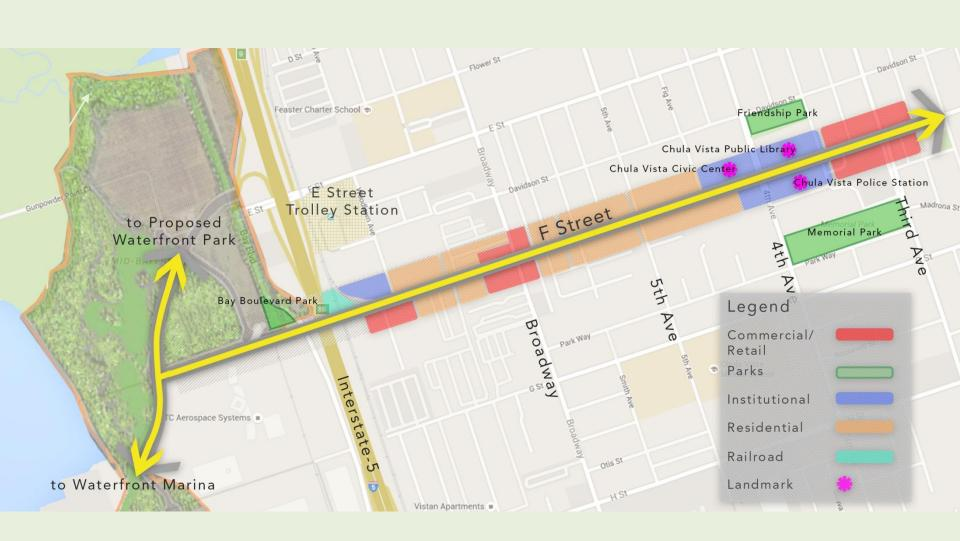






## **Project Location**







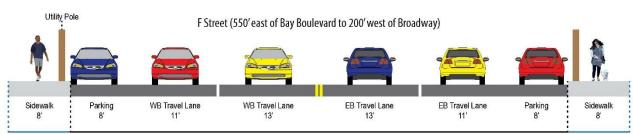
# **Existing Conditions**

#### Existing Conditions – Roadway





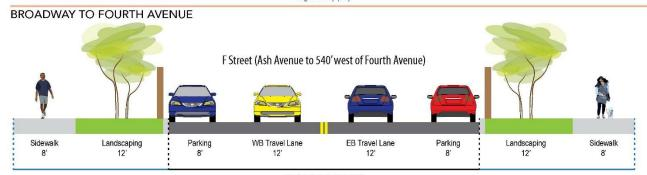
#### **BAY BOULEVARD TO BROADWAY**



Existing Curb-to-Curb (64') Right of Way (80')



VIEW LOOKING WEST TOWARD WOODLAWN AVE



Existing Curb-to-Curb (40') Right of Way (80')



VIEW LOOKING WEST TOWARD 5TH AVE



Existing Curb-to-Curb (64') Right of Way (80')



F STREET AT LANDIS AVE, LOOKING EAST

#### Existing Conditions – Bicycle Facilities MIIG CHITAVISTA













#### Existing Conditions – Pedestrian Facilities MIC CHUTAVISTA














# **Existing Conditions - Transit**













# **Existing Conditions - Parking**









### Existing Conditions - Landscape















# Community Input and Conceptual Design

#### Workshop #1 – December 15, 2016 MIC CHIEF















#### Workshop #1 – Visual Preference Survey MIIG CHUTAVISTA





#### **Bike Facilities**



#### Branding/Placemaking



#### **Urban Design Amenities**



#### Walkability and Safety



#### Wayfinding Preferences



# Workshop #1 — Summary of Community Input



#### VISUAL PREFERENCE SURVEY

The workshop included a visual preference survey. Participants were asked to rank their top three preferences for wayfinding, branding/placemaking, urban design amenities, walkability and safety, and bike facilities. The top three preferences for each topic were:

- Wayfinding:
  - 1. Street signs
  - Directional signage
  - 3. Information
- Branding/Placemaking:
  - Celebrate history
  - Connections to nature
  - 3. Bike commute corridor
- Urban Design Amenities
  - 1. Street trees
  - 2. Plazas/parklets
  - 3. On-street parking
- Walkability and Safety
  - 1. Mid-block crossing
  - 2. Enhanced crosswalks
  - 3. Widened sidewalks
- Bike Facilities
  - 1. Class I Multi use
  - 2. Class IV Cycle Track
  - 3. Class II Standard bike lane

#### **QUESTIONNAIRE**

A questionnaire in English and Spanish was mailed to residents and businesses along the F Street corridor prior to the workshop, hosted on the City's website, and available at the workshop. A total of 198 completed questionnaires were received. The questionnaire included 18 questions related to street elements, traffic and parking, bike facilities, and design concepts for F Street Promenade. The top three preferences for each topic were:

- Street elements:
  - 1. Pedestrian lighting
  - 2. Relocating existing overhead utilities underground
  - 3. Dedicated bicycle ways
- Destinations on bike:
  - 1. Bayfront area
  - 2. Bayshore Bikeway
  - 3. Third Avenue
- Design concepts:
  - 1. Bay to City Link
  - 2. Nature
  - Chula Vista History
- Additional Input:
  - Relocate on-street parking to accommodate dedicated bike ways
  - Eliminate of one lane of traffic in each direction (from Broadway to Woodlawn) to create a center median

#### Workshop #2 – March 11, 2017













# Workshop #2 – Summary of Community Input



#### **WORKSHOP #2**

- Approximately 65 people attended the workshop
- Graphics were displayed on boards along F Street
- A demonstration of proposed roadway reconfiguration with protected bike lane was implemented on F Street using reflector tape and traffic cones.
  Bikes were available for participants to try out the demonstration facility.

#### **CONCEPT BOARDS**

Two Concepts, A & B, were presented at the workshop

#### COMMENT CARD

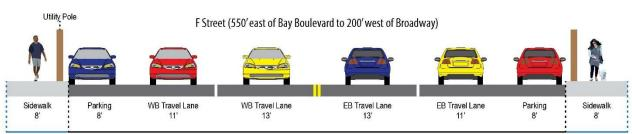
 Input from the 59 comment cards received indicated general preference for Concept A

#### Existing Conditions – Roadway










Existing Curb-to-Curb (64') Right of Way (80')



VIEW LOOKING WEST TOWARD WOODLAWN AVE



Existing Curb-to-Curb (40') Right of Way (80')



VIEW LOOKING WEST TOWARD 5TH AVE



Existing Curb-to-Curb (64') Right of Way (80')



F STREET AT LANDIS AVE, LOOKING EAST

# Concept A – Character Sketches MIC CHILLIAN





**VIEW 1: EXISTING** 



**VIEW 1: PROPOSED** 



**VIEW 2: EXISTING** 



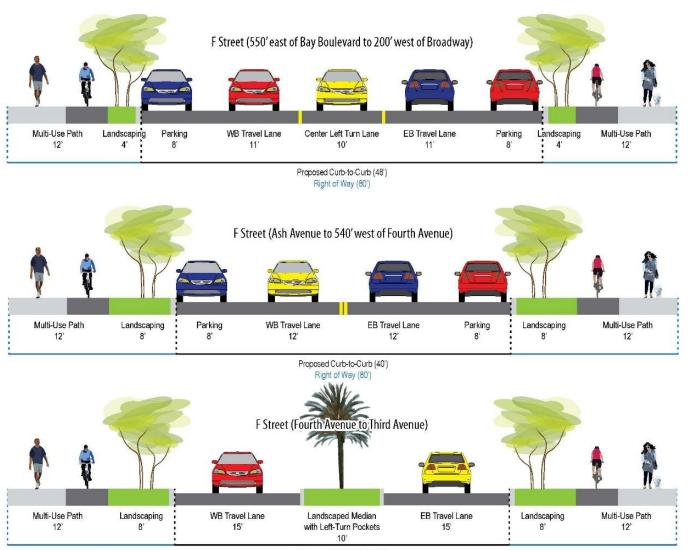
**VIEW 2: PROPOSED** 



## Concept A – Cross-Sections







Proposed Curb-to-Curb (40') Right of Way (80')

# Concept B – Character Sketches MIII CHILLIAN





**VIEW 1: EXISTING** 



**VIEW 1: PROPOSED** 



**VIEW 2: EXISTING** 

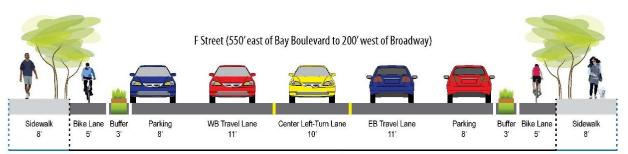


**VIEW 2: PROPOSED** 



## Concept B – Cross-Sections





Proposed Curb-to-Curb (64') Right of Way (80')



Proposed Curb-to-Curb (56') Right of Way (80')





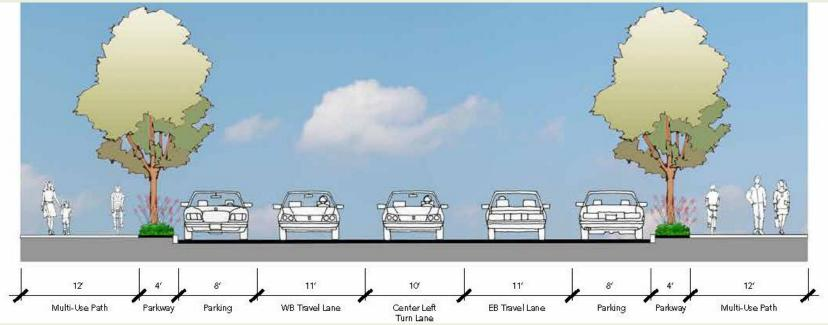
# Final Streetscape Plan

## West







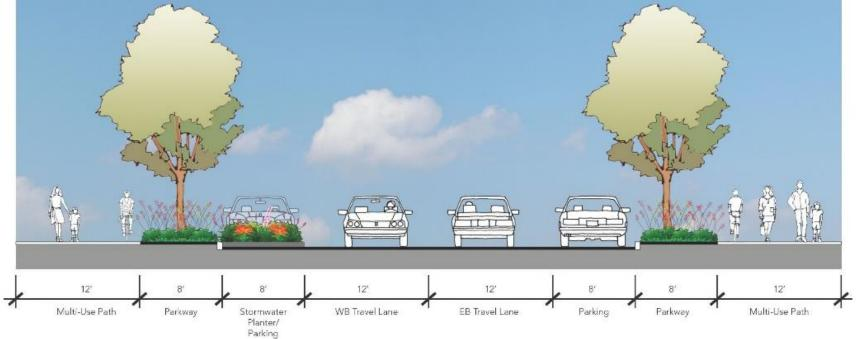


### Central







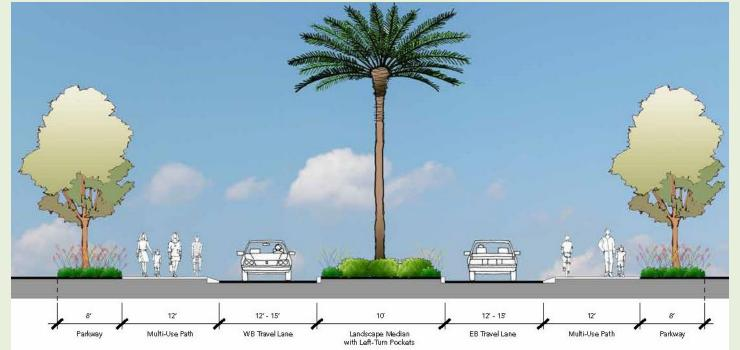


### East









# Birdseye Perspectives











## Final Streetscape Plan







# Master Plan Design Elements

#### **Corridor Themes**



#### Chula Vista Rail History







Connections to Nature







# Sustainability













#### Circulation - Roundabout










#### Circulation – Multi-use Path









## Safety Elements – Examples











#### Plant Palette – Trees




















## Plant Palette – Understory



















# Plant Palette – Pollinator Plants and Stormwater























# Branding and Placemaking – Examples











### Next Steps



#### **Anticipated Project Schedule**

March 2018

- July 2018
- August 2018
- December 2018
- Jul '19 Jun '20
- July 2020
- Jul '20 Nov '20
- December 2020

- City Council Approval of Master Plan, Adoption of Resolutions, and Apply for SGIP Grant for Phase1 (Bay Blvd. to Broadway)
- Notification from SANDAG if Awarded Grant
- 30% Construction Documents (CD's)
- Enter into Agreement with SANDAG
- Estimated Utility Undergrounding Work
- 100% Complete CD's
- Advertise & Award Construction Contract for Phase 1
- Commence Construction Phase 1

#### Requested Action



# Staff recommends that Council adopt the following Resolutions:

- A. Resolution of the City Council of the City of Chula Vista approving the F Street Promenade Streetscape Master Plan from Bay Boulevard to Third Avenue
  - With the following added language to the document: Chapter 4 Final Streetscape Plan, Page 32, first paragraph,
    - "Overall, the proposed streetscape improvements meet the desires of the community and will be an important foundation for future detailed design work, leading towards eventual implementation of the F Street Streetscape Master Plan. It is the intent of this plan that as the Port of San Diego, in conjunction with the City of Chula Vista, continue their Bayfront planning efforts, the bicycle and pedestrian connections proposed in this document are integrated into Bayfront improvements, strengthening the linkage between the Bayfront and Downtown's Village District at Third Avenue. The final streetscape plan on pages 30 - 31 illustrates the extent, location, and types of overall improvements."

#### Requested Action



# Staff recommends that Council adopt the following Resolutions:

 B. Resolution of the City Council of the City of Chula Vista approving the application for *TransNet* Grant Funds from the San Diego Association Of Governments (SANDAG) through the Smart Growth Incentive Program Grant for Fiscal Year 2018/2019, certifying that matching funds will be available therefor, and authorizing the City Manager, or Designee, to execute all documents necessary to secure grant



