

Presentation to Chula Vista City Council

Schematic Design for Harbor Park and Sweetwater Park at Chula Vista Bayfront



September 24, 2019

Background

- May 2010:
- August 2012:
- July 2016: •
- April 2018: •

August 2018:

Final EIR for the Bayfront Master Plan approved

- Port Master Plan Amendment certified
- Agreement with KTUA/Petersen Studio for CVB Park Design
- Disposition and Development Agreement (DDA) with RIDA for Resort Hotel and Convention Center
- Start Schematic Design and Outreach for Harbor and Sweetwater Park



Sweetwater and Harbor Park

Harbor Park Presentation



Sweetwater and Harbor Park

HARBOR PARK Presentation to Chula Vista City Council

PETERSEN STUDIO September 24, 2019







HARBOR PARK 25 ACRES

- Active and Vibrant Waterfront Destination
- Reconnects City of CV and Region to the Bay
- Diverse Amenities and Experiences
- Robust Programming of Events and Activities
- Unparalleled Regional Waterfront Destination
- Supports the Ongoing Revitalization of CVBD
- Leverage Bay as a Natural Destination
- Multiple Opportunities to Interact with the Bay
- Over 216 Dedicated Parking Stalls
- Implemented in Phases \$19.5 Million Ph. 1

HARBOR PARK KTUA / PETERSEN STUDIO

Let us know which **activities and features** you would like the park to include by marking the circles next to your **4 highest priorities** in each category.



- O improved accessible beach
- O waterfront promenade
- 🔘 pier / jetty
- 🔘 boat rental / boat house
- 🔘 kayaking / paddleboard
- 🔘 swimming
- beach volleyball
- Sunbathing
- O fishing
- O overlook
- O boardwalk / deck
- bayside seating terraces
- water taxi connection



- 🔘 multi-use lawn
- O pickup sports
- O basketball
- O bocce / shuffleboard
- O playground
- O explorational play
- O picnic / bbq
- 🔾 tai chi / yoga
- O walking / running loop
- 🔘 bike path
- O bike / equipment rental
- O fitness equipment
- O restrooms



- O interactive fountain
- O inviting night lighting
- 🔘 café / restaurant
- 🔘 beer garden
- food trucks
- O shade structures
- O rotating art exhibits
- O permanent art / sculpture
- O historic interpretation
- O reading room / book drop
- O information kiosks
- 🔘 display gardens
- 🔘 rain gardens

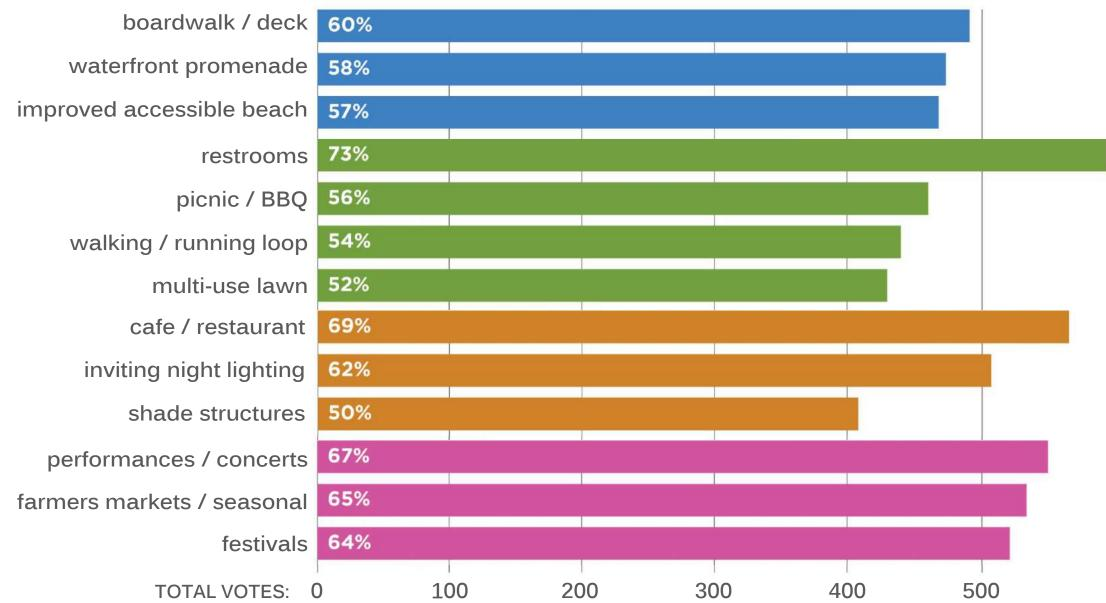


- O civic gathering
- O performances / concerts
- O outdoor movies
- O festivals
- O open-air stage
- O event lighting
- O swim / bike / run races
- O farmers markets / seasonal
- O fitness classes
- O weddings / quinceañeras
- O private / corporate events
- O conference center events
- O augmented / virtual reality

HARBOR PARK KTUA / PETERSEN STUDIO

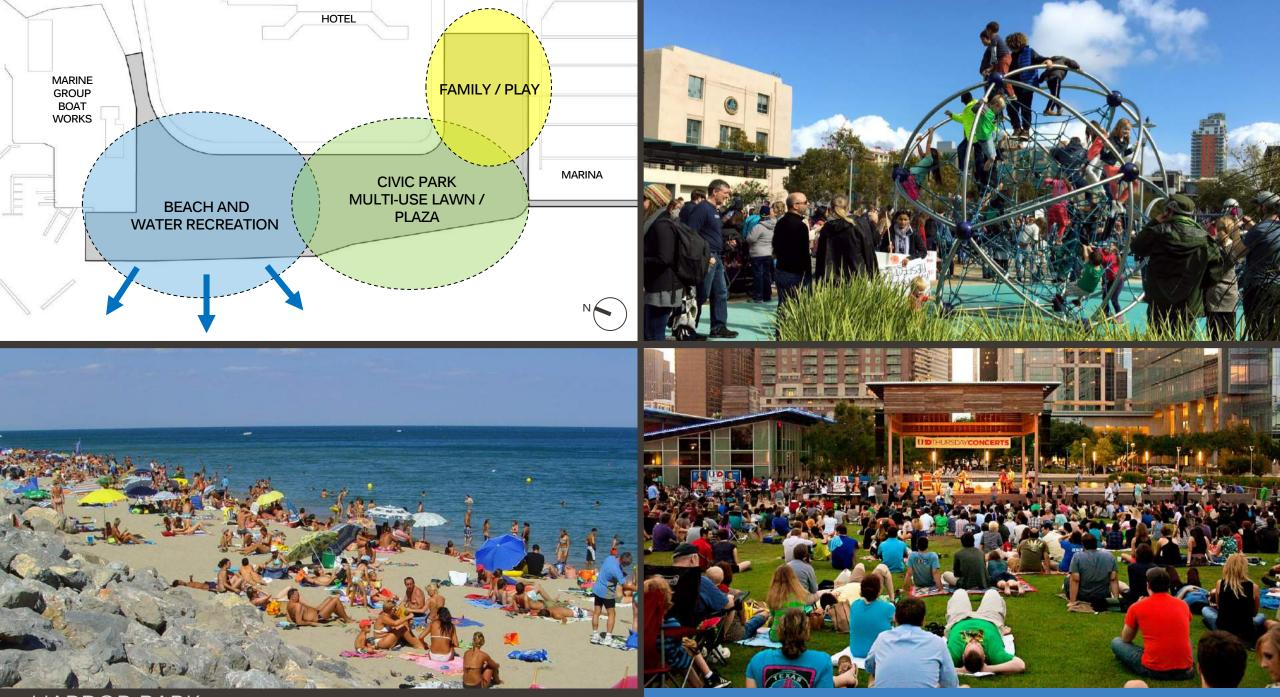
COMMUNITY MEETING #1 PROGRAM SURVEY

821 COMMUNITY SURVEY RESPONSES

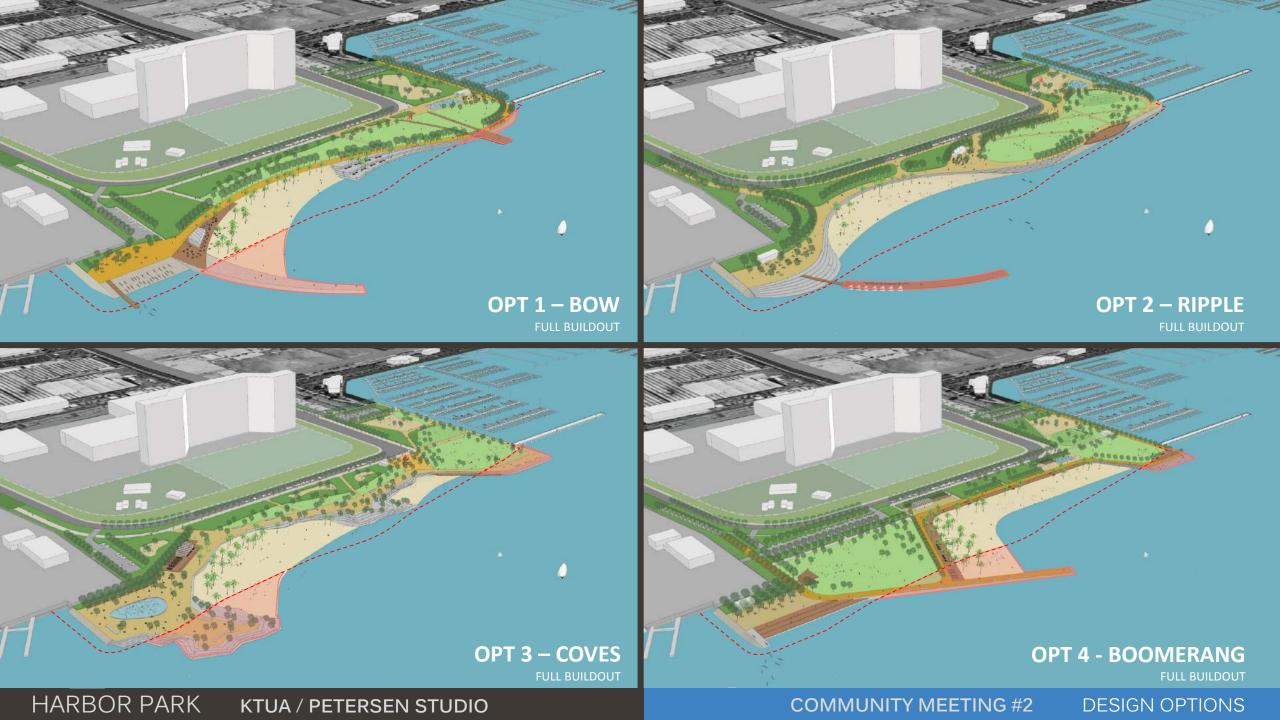


HARBOR PARK **KTUA / PETERSEN STUDIO**

HIGHEST COMMUNITY PRIORITIES



PROGRAM ZONES







KTUA / PETERSEN STUDIO

PLAY AND PICNIC IN GARDEN CONTEXT



INTERACTIVE FOUNTAIN, GREAT LAWN, AND 'H' STREET PIER



LAWN EVENTS AND ACTIVITIES







WATERFRONT PROMENADE



DIVERSIFIED SHORELINE FROM 'H' STREET PIER



POCKET MARSH WITH RIPRAP EDGE



BEACH COVE WITH TERRACED HEADLAND



BEACH ACTIVITIES



KTUA / PETERSEN STUDIO

BEACH COVE WITH CAFÉ AND BOAT RENTAL



CAFÉ AND BOAT RENTAL







PHASE 1 IMPROVEMENTS - \$19.5M

NORTH END BEACH AND TERRACED SHORELINE



NORTH END BEACH AND TERRACED SHORELINE





50% SCHEMATIC DESIGN

Sweetwater Park Presentation



Sweetwater and Harbor Park

SWEETWATER PARK

PRESENTATION TO CHULA VISTA CITY COUNCIL SEPTEMBER 24, 2019

A REAL PROPERTY AND A REAL PROPERTY A REAL PRO







SWEETWATER PARK

PARK AREAS

PARK - 21 ACRES CONNECTOR PARK - 2 ACRES PARK BUFFER - 26 ACRES LIVING COAST STAGING - 2 ACRES

PARK GUIDELINES

- PASSIVE & NATURAL CHARACTER
- INCLUSIVE & ACCESSIBLE
- NO ORGANIZED SPECIAL EVENTS OR ORGANIZED SPORTS
- LOW-INTENSITY, NATURE-BASED ACTIVITY AREAS
- NATURAL & HISTORICAL
 INTERPRETIVE ELEMENTS
- BAY SHORELINE & WILDLIFE REFUGE
 PROTECTED FROM PARK ACTIVITY
- 216 PARK PARKING SPACES (DEVELOPMENT REQUIREMENT)
- 100 LIVING COAST DISCOVERY CENTER PARKING SPACES (DEVELOPMENT REQUIREMENT)

SWEETWATER PARK • KTUA

SWEETWATER PARK - CONTEXT

	FOCUS ON LIFE CYCLES IN NATURE: HUMAN, SOLAR, TIDAL, GEOLOGIC
· ·	FACILITATES MOVEMENT THROUGH PARK

- EMPHASIS ON AGE-BASED PASSIVE ACTIVITY AREAS
- PROVIDING A VISUAL CONNECTION TO THE BAY

LIFE COCYCLES

ALTERNATIVE 1 - LIFECYCLES CONCEPT

- FOCUS ON SITE-APPROPRIATE NATIVE PLANTS AND ECO-TONES
- FACILITATES CURIOSITY AND LEARNING ABOUT THE ECOLOGY OF THE BAYFRONT
- EMPHASIS ON NATURE-BASED ADVENTURE ACTIVITIES
- CREATION OF NATURAL LANDFORMS TO ACCESS VIEWS TO THE BAY

ECO **Tones**

ALTERNATIVE 2 - ECOTONES CONCEPT

SWEETWATER PARK

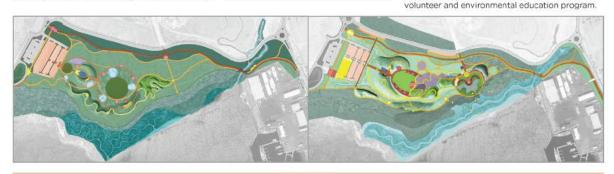
Please select your reaction to each of the differences between the alternatives. Generally, try to select just one "love it" per each alternative element so that we can find clear community priorities. Write in any major reason for your love or dislikes.




Celebrate time and changes through life cycles General comments: including human cycles, seasonal, tidal and natural biological cycles. Be inspired and encouraged to extend your own health through increased activity.



Walk through and learn about eco-tone edges of different habitats and immerse yourself into the views, sounds, smells, and character of the bay's natural habitats. The concept also supports a

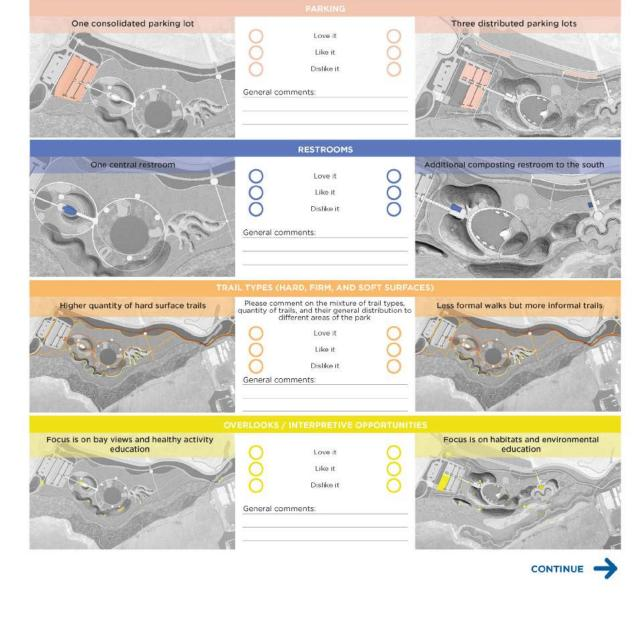






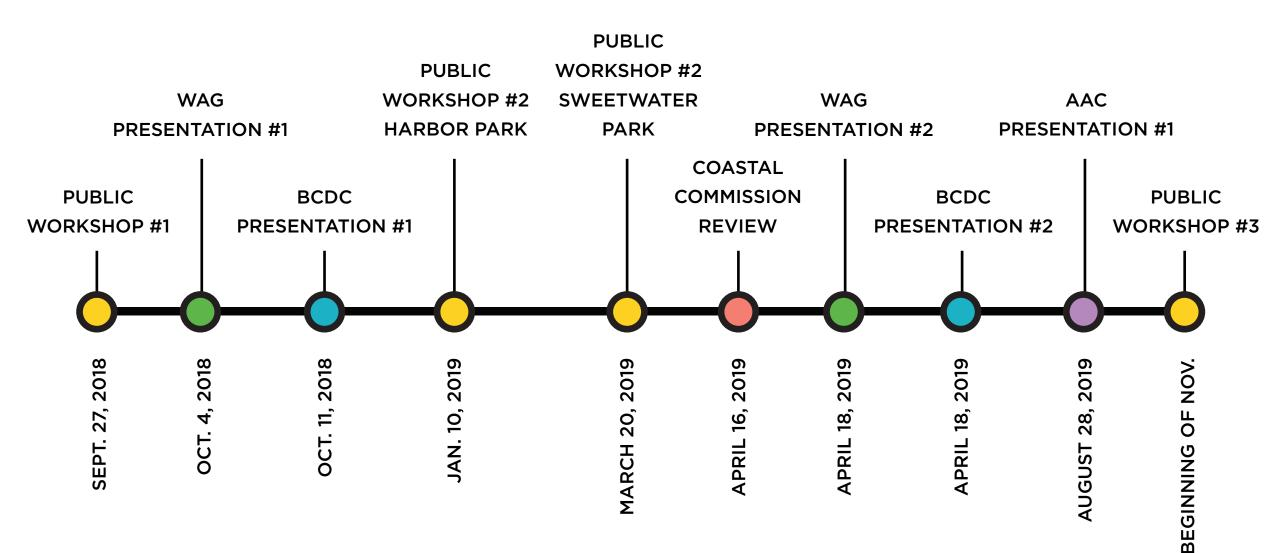
	RESTROOMS	
0	Love it	C
Õ	Like it	Õ
Õ	Dislike it	Č
eneral con	nments:	





SWEETWATER PARK • KTUA

PROJECT MILESTONES





50% SCHEMATIC DESIGN CONCEPT

RV RESORT

LIVING COAST DISCOVERY CENTER LOOP & LOT

SWEETWATER PROMENADE (NIC)

LAGOONDRIVE

OUTER BUFFER (FUTURE PHASE NIC)

SAN DIEGO BAY NATIONAL WILDLIFE REFUGE

SAN DIEGO BAY

MARINA PARKWAY

SWEETWATER PARK • KTUA

50% SCHEMATIC DESIGN CONCEPT

MARINE

BOATWORKS



SCHEMATIC RENDERING - PARK ENTRY



SCHEMATIC RENDERING - RESTROOM & GROUP EDUCATION RING





SCHEMATIC RENDERING - MEADOW ARRIVAL PLAZA



SCHEMATIC RENDERING - NATURE PLAYGROUND



SCHEMATIC RENDERING - DUNE BOARDWALK & ADVENTURE PLAY

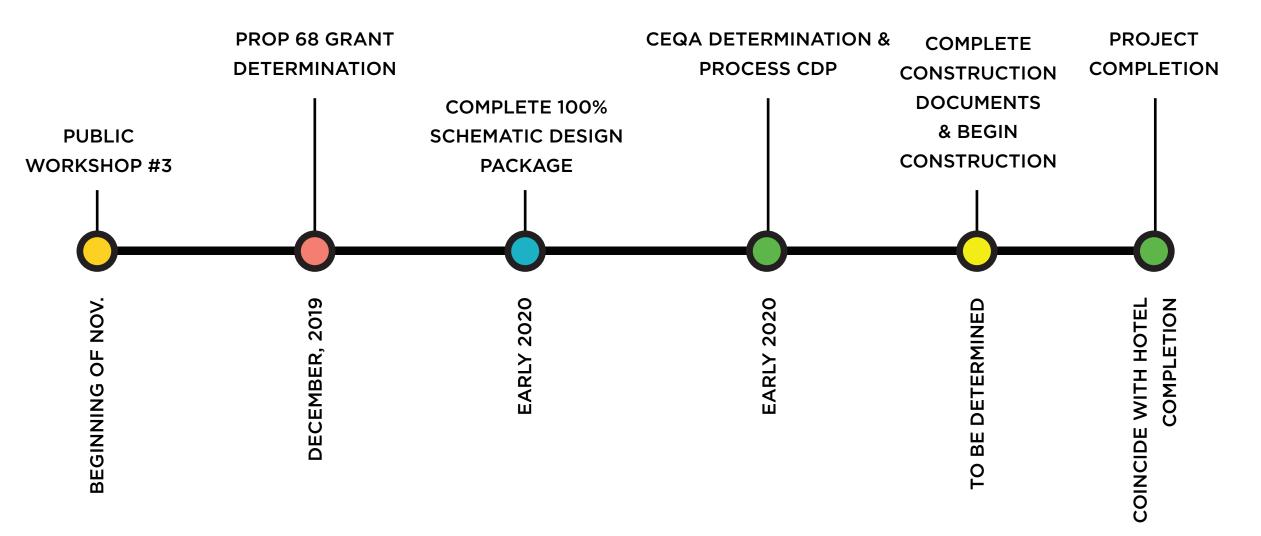


SCHEMATIC RENDERING - MAP PLAZA & OVERLOOK



SCHEMATIC RENDERING - INTERPRETIVE CHANNEL PLATFORM

NEXT STEPS







Next Steps:

- Third Public Workshop: November 2019
- Complete Schematic Design, CEQA Review, and **Issue Coastal Development Permit: Early 2020**



Sweetwater and Harbor Park